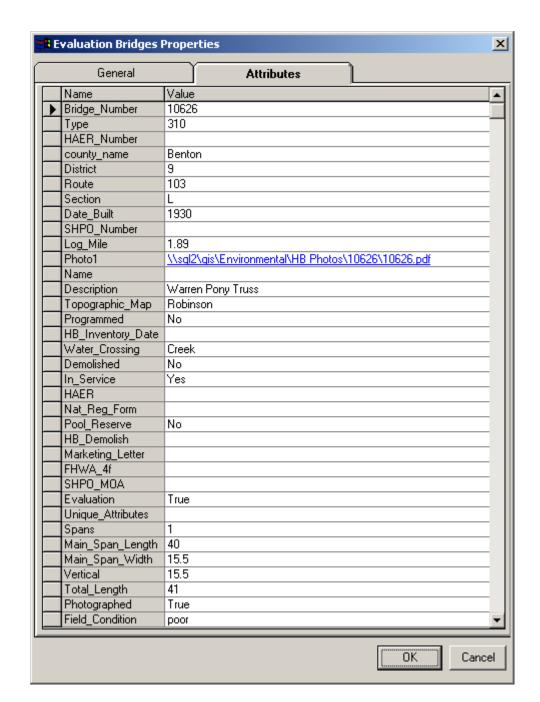


Warren Pony Truss

(23)

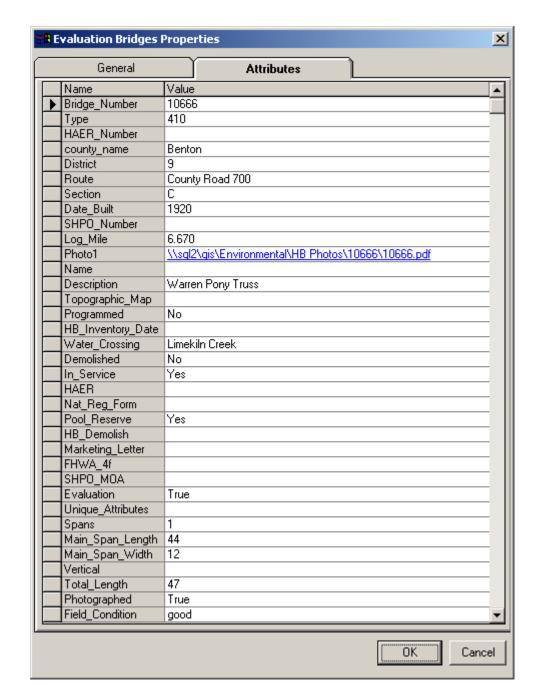
- * In-Service NR Warren Pony Truss (1)
- Demolished NR and RP Warren Pony Truss (5)
- Preserved Warren Pony Truss (0)
- Reserve Pool Warren Pony Truss (0)
- Evaluation Warren Pony Truss (22)





EVALUATION BRIDGE #10626
COUNTY ROAD 103
BENTON COUNTY
WARREN PONY TRUSS
CONDITION - POOR
BUILDER - UNKNOWN





EVALUATION BRIDGE #10666

COUNTY ROAD 700

BENTON COUNTY

WARREN PONY TRUSS

CONDITION - GOOD

BUILDER - UNKNOWN



General	Attributes	
Name	Value	
Bridge_Number	11054	
Туре	310	
HAER_Number		
county_name	Clark	
District	7	
Route	12	
Section	Н	
Date_Built	1923	
SHPO_Number		
Log_Mile	3.85	
Photo1	\\sql2\qis\Environmental\HB Photos\11054\11054.pdf	
Name		
Description	Warren Pony Truss	
Topographic_Map	Gurdon	
Programmed	No	
HB_Inventory_Date		
Water_Crossing	McNeely Creek	
Demolished	No	
In_Service	Yes	
HAER		
Nat_Reg_Form		
Pool_Reserve	No	
HB_Demolish		
Marketing_Letter		
FHWA_4f		
SHPO_MOA		
Evaluation	True	
Unique_Attributes		
Spans	1	
Main_Span_Length	71	
Main_Span_Width	18	
Vertical Vertical		
Total_Length	73	
Photographed	True	
Field_Condition	minimal	

EVALUATION BRIDGE #11054

COUNTY ROAD 12

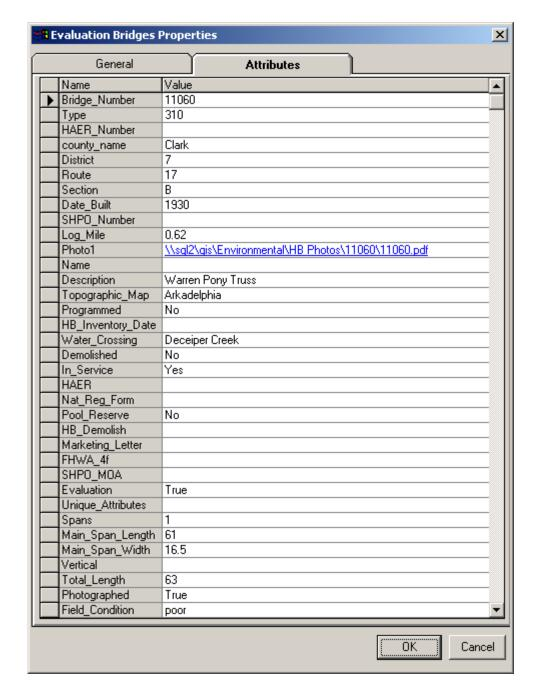
CLARK COUNTY

WARREN PONY TRUSS

CONDITION – MINIMAL

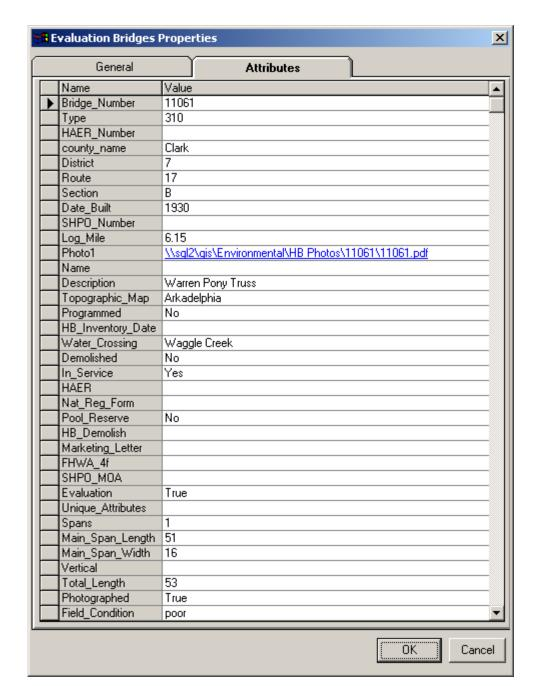
BUILDER - UNKNOWN





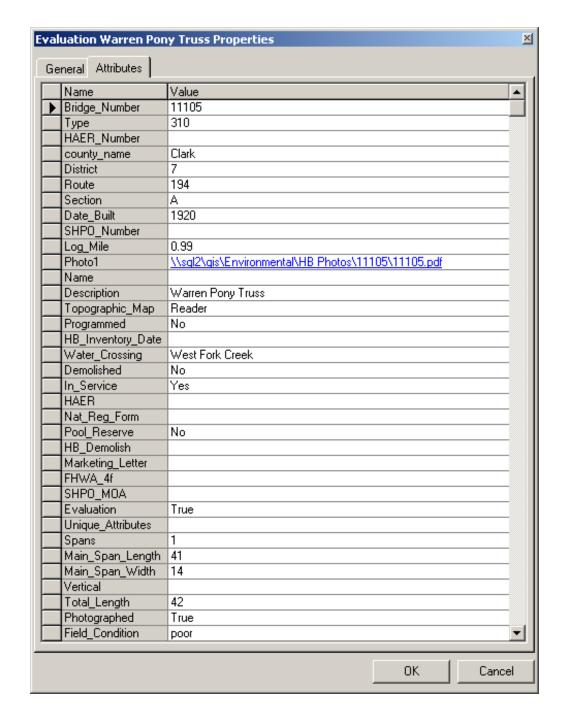
EVALUATION BRIDGE #11060
COUNTY ROAD 17
CLARK COUNTY
WARREN PONY TRUSS
CONDITION - POOR
BUILDER - UNKNOWN





EVALUATION BRIDGE #11061
COUNTY ROAD 17
CLARK COUNTY
WARREN PONY TRUSS
CONDITION - POOR
BUILDER - UNKNOWN





EVALUATION BRIDGE #11105

COUNTY ROAD 194

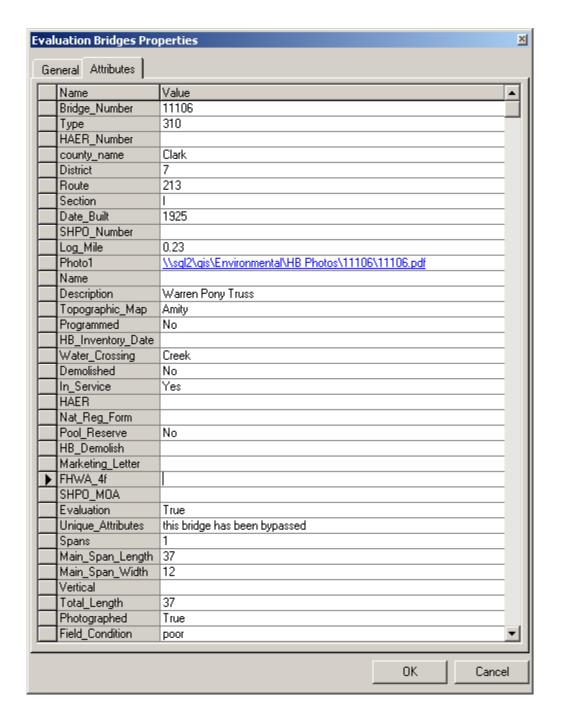
CLARK COUNTY

WARREN PONY TRUSS

CONDITION - POOR

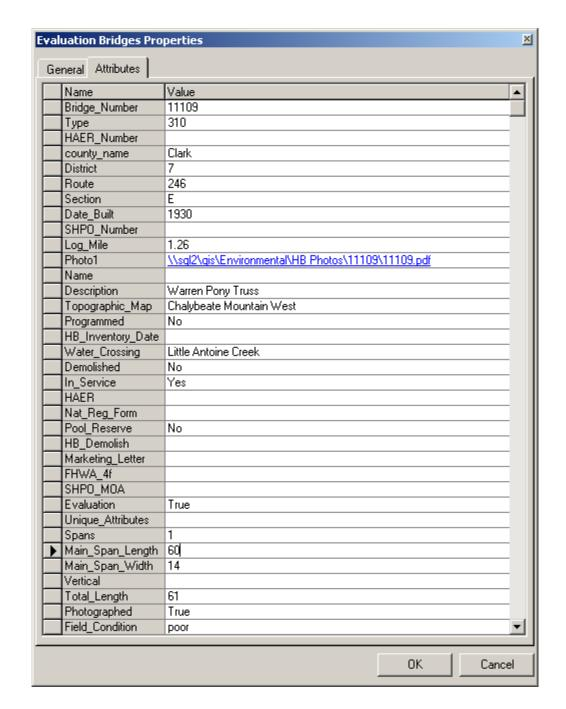
BUILDER - UNKNOWN





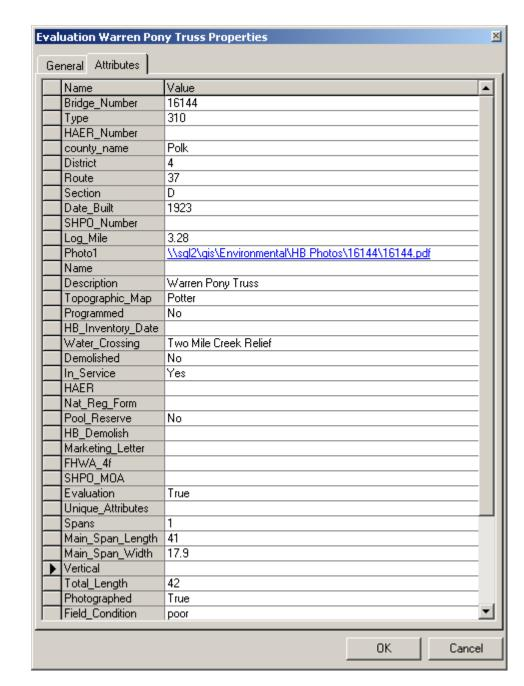
EVALUATION BRIDGE #11106
COUNTY ROAD 213
CLARK COUNTY
WARREN PONY TRUSS
CONDITION - POOR
BUILDER - UNKNOWN





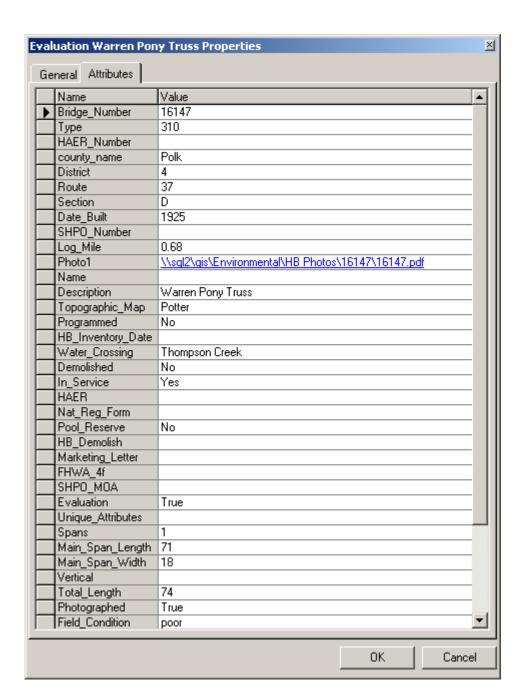
EVALUATION BRIDGE #11109
COUNTY ROAD 246
CLARK COUNTY
WARREN PONY TRUSS
CONDITION – POOR
BUILDER - UNKNOWN





EVALUATION BRIDGE #16144
COUNTY ROAD 37
POLK COUNTY
WARREN PONY TRUSS
CONDITION - POOR
BUILDER - UNKNOWN





EVALUATION BRIDGE #16147

COUNTY ROAD 37

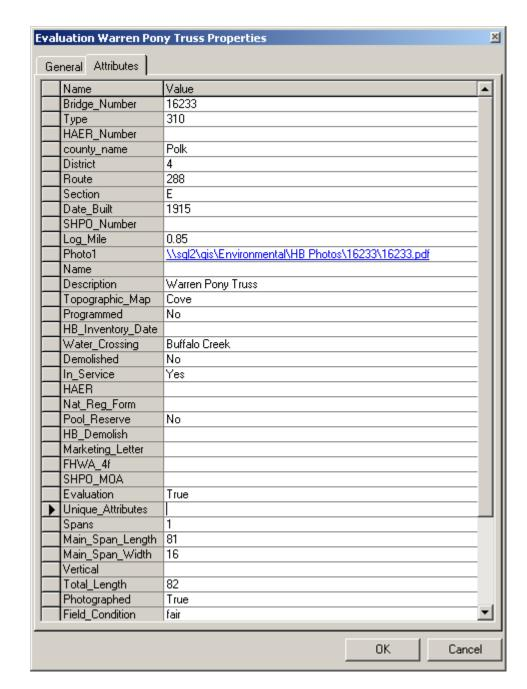
POLK COUNTY

WARREN PONY TRUSS

CONDITION - POOR

BUILDER - UNKNOWN





EVALUATION BRIDGE #16233
COUNTY ROAD 288
POLK COUNTY
WARREN PONY TRUSS
CONDITION - FAIR
BUILDER - UNKNOWN



٦	Name	Value	
Ī	Bridge_Number	16245	
Ī	Туре	310	
	HAER_Number		
	county_name	Polk	
	District	4	
-	Route	675	
	Section	В	
	Date_Built	1915	
	SHPO_Number		
	Log_Mile	0.13	
	Photo1	\\sql2\qis\Environmental\HB Photos\16245\16245.pdf	
	Name		
	Description	Warren Pony Truss	
	Topographic_Map	Big Fork	
	Programmed	No	
	HB_Inventory_Date		
	Water_Crossing	Big Fork Creek	
	Demolished	No	
	In_Service	Yes	
	HAER		
•	Nat_Reg_Form		
	Pool_Reserve	No	
	HB_Demolish		
	Marketing_Letter		
	FHWA_4f		
	SHPO_MOA		
	Evaluation	True	
	Unique_Attributes		
	Spans	1	
	Main_Span_Length	68	
	Main_Span_Width	14.5	
	Vertical		
	Total_Length	72	
	Photographed	True	
	Field_Condition	poor	

EVALUATION BRIDGE #16245

COUNTY ROAD 675

POLK COUNTY

WARREN PONY TRUSS

CONDITION - POOR

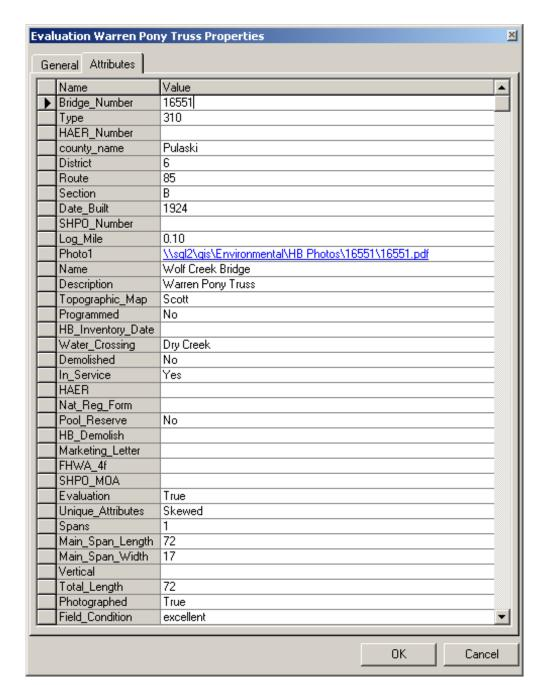
BUILDER - UNKNOWN



Name	Value
Bridge Number	16254
Туре	310
HAER_Number	
county_name	Pope
District	8
Route	14
Section	E
Date_Built	1940
SHPO Number	
Log Mile	2.33
Photo1	\\sql2\gis\Environmental\HB Photos\16254\16254.pdf
Name	
Description	Warren Pony Truss
Topographic_Map	Treat
Programmed	No
HB_Inventory_Date	
Water_Crossing	Levi Branch
Demolished	No
In_Service	Yes
HAER	
Nat_Reg_Form	
Pool_Reserve	No
HB_Demolish	
Marketing_Letter	
FHWA_4f	
SHPO_MOA	
Evaluation	True
Unique_Attributes	
Spans	1
Main_Span_Length	80
Main_Span_Width	19
Vertical	
Total_Length	82
Photographed	True
Field Condition	good

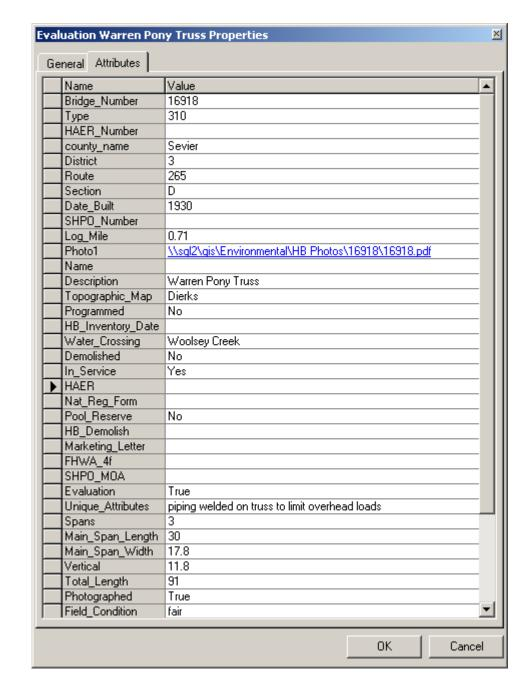
EVALUATION BRIDGE #16254
COUNTY ROAD 14
POPE COUNTY
WARREN PONY TRUSS
CONDITION - GOOD
BUILDER - UNKNOWN





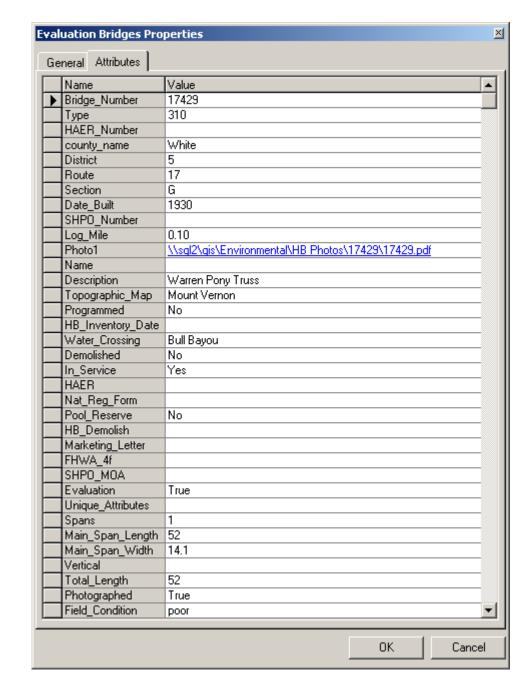
EVALUATION BRIDGE #16551
COUNTY ROAD 85
PULASKI COUNTY
WARREN PONY TRUSS
CONDITION - EXCELLENT
BUILDER - UNKNOWN





EVALUATION BRIDGE #16918
COUNTY ROAD 265
SEVIER COUNTY
WARREN PONY TRUSS
CONDITION - FAIR
BUILDER - UNKNOWN





EVALUATION BRIDGE #17429
COUNTY ROAD 17
WHITE COUNTY
WARREN PONY TRUSS
CONDITION - POOR
BUILDER - UNKNOWN



	General	Attributes	
	Name	Value	
	Bridge_Number	17466	
	Туре	310	
	HAER_Number		
	county_name	White	
	District	5	
	Route	50	
	Section	I	
	Date_Built	1925	
	SHPO_Number		
	Log_Mile	1.88	
	Photo1	\\sql2\qis\Environmental\HB Photos\17466\17466.pdf	
	Name		
	Description	Warren Pony Truss	
	Topographic_Map	McRae	
	Programmed	No	
	HB_Inventory_Date		
	Water_Crossing	Bull Creek	
	Demolished	No	
	In_Service	Yes	
	HAER		
	Nat_Reg_Form		
	Pool_Reserve	No	
	HB_Demolish		
	Marketing_Letter		
	FHWA_4f		
	SHPO_MOA		
	Evaluation	True	
	Unique_Attributes		
	Spans	1	
	Main_Span_Length	67	
	Main_Span_Width	17.7	
	Vertical		
	Total_Length	108	
	Photographed	True	
Ī	Field_Condition	poor	

EVALUATION BRIDGE #17466

COUNTY ROAD 50

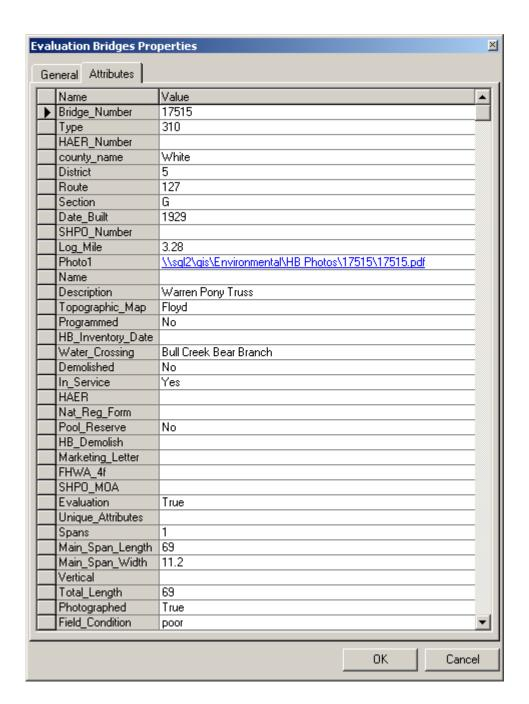
WHITE COUNTY

WARREN PONY TRUSS

CONDITION – POOR

BUILDER - UNKNOWN





EVALUATION BRIDGE #17515

COUNTY ROAD 127

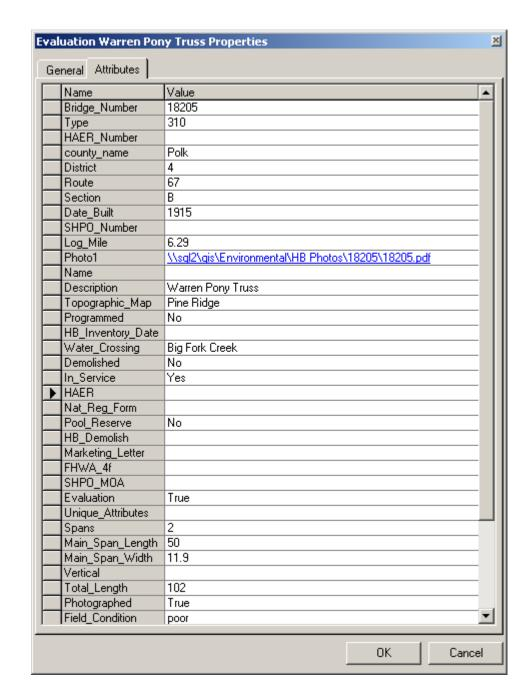
WHITE COUNTY

WARREN PONY TRUSS

CONDITION - POOR

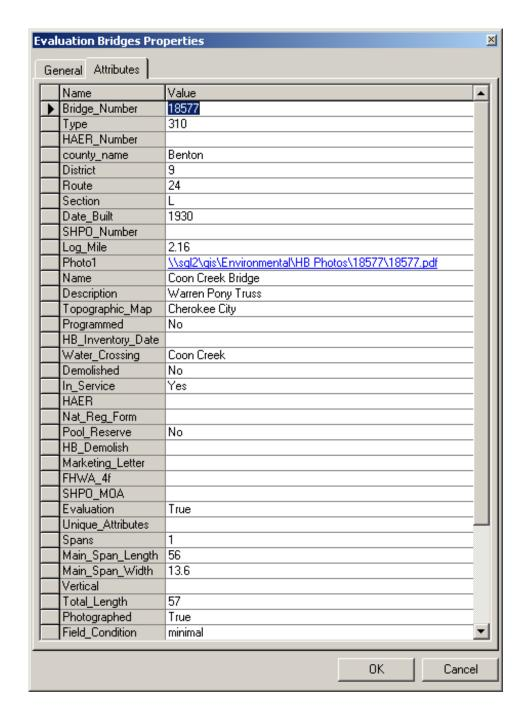
BUILDER - UNKNOWN





EVALUATION BRIDGE #18205
COUNTY ROAD 67
POLK COUNTY
WARREN PONY TRUSS
CONDITION - POOR
BUILDER - UNKNOWN





EVALUATION BRIDGE #18577

COUNTY ROAD 24

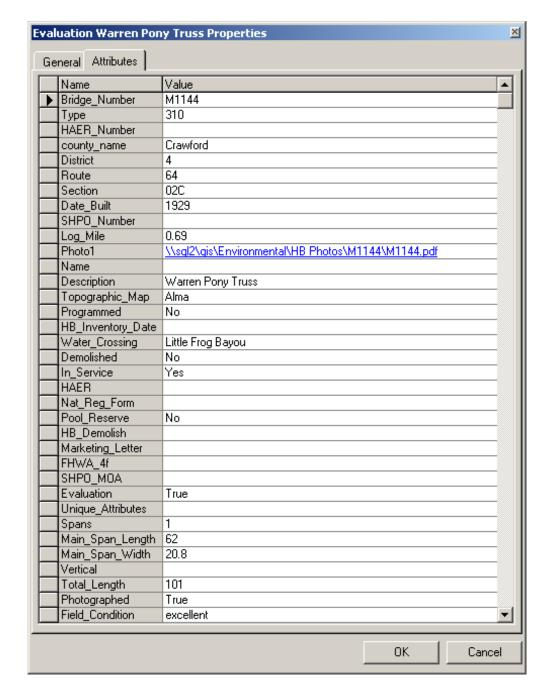
BENTON COUNTY

WARREN PONY TRUSS

CONDITION – MINIMAL

BUILDER – UNKNOWN





EVALUATION BRIDGE #M1144

US HIGHWAY 64B

CRAWFORD COUNTY

WARREN PONY TRUSS

CONDITION – EXCELLENT

BUILDER - UNKNOWN